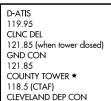
EC-2,

## CAVVS FOUR DEPARTURE (RNAV)

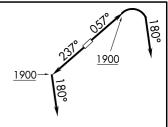


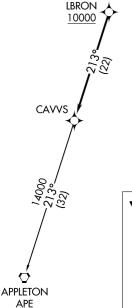
125.35 346.325

26 DEC 2024 to

23 JAN 2025

# TOP ALTITUDE: ASSIGNED BY ATC





NOTE: RADAR required.

NOTE: RNAV 1.

NOTE: DME/DME/IRU or GPS required.

#### TAKEOFF MINIMUMS:

Rwys 6, 24: Standard with a minimum climb of 500' per NM to 1400.

#### 7

### DEPARTURE ROUTE DESCRIPTION

TAKEOFF RUNWAY 6: Climb on heading 057° to 1900, then right turn heading 180° or as assigned by ATC for RADAR vectors to cross LBRON at or above 10000, thence....

TAKEOFF RUNWAY 24: Climb on heading 237° to 1900, then on heading 180° or as assigned by ATC for RADAR vectors to cross LBRON at or above 10000, thence....

....on track 213° to CAVVS, then on (transition). Maintain altitude assigned by ATC, expect filed altitude ten minutes after departure.

APPLETON TRANSITION (CAVVS4.APE)

NOTE: Chart not to scale.

 $\begin{array}{c} \text{CLEVELAND, OHIO} \\ \text{CUYAHOGA COUNTY } (CGF) \end{array}$