

APP CRS **302°**
 Rwy Idg **5000**
 TDZE **3333**
 Apt Elev **3333**

RNAV (GPS) RWY 30

PINE RIDGE (IEN)

RNP APCH.

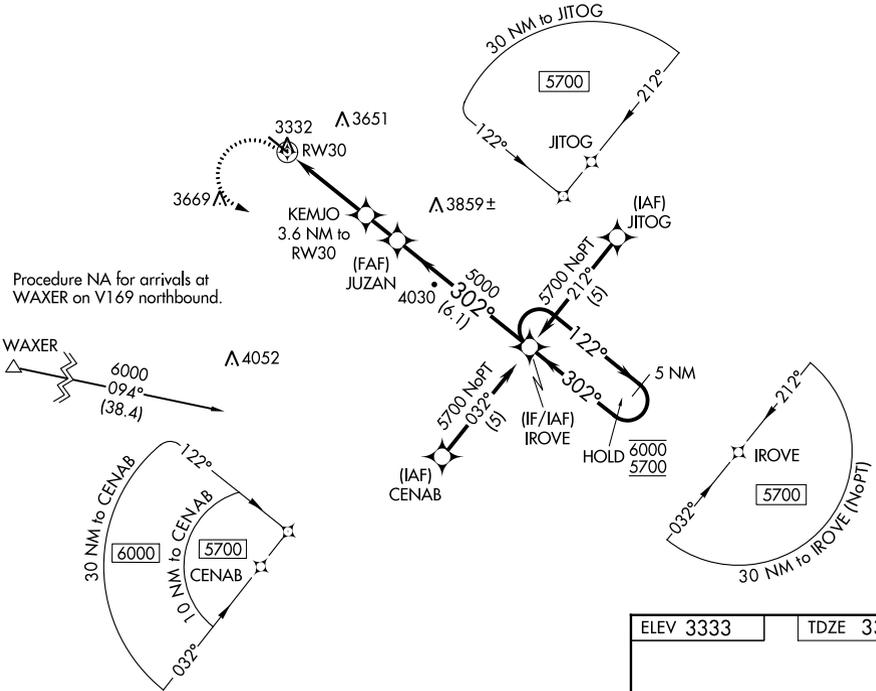
▽
▲ Rwy 30 helicopter visibility reduction below ¾ SM NA.

MISSED APPROACH: Climbing left turn to 5700 direct IROVE and hold.

ASOS
126.775

DENVER CENTER
127.95 338.2

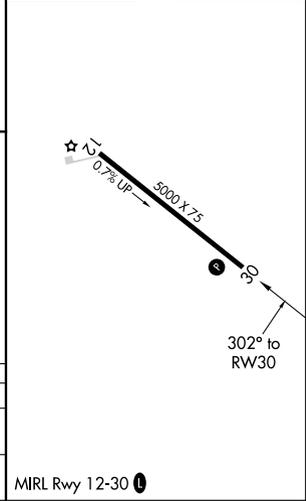
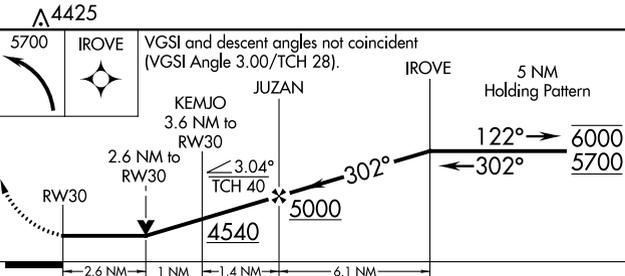
CTAF
122.9 0



NC-1, 26 DEC 2024 to 23 JAN 2025

NC-1, 26 DEC 2024 to 23 JAN 2025

ELEV 3333 TDZE 3333



CATEGORY	A	B	C	D
LNAV MDA	4180-1 847 (900-1)	4180-1¼ 847 (900-1¼)		NA
C CIRCLING	4180-1 847 (900-1)	4180-1¼ 847 (900-1¼)		NA

MIRL Rwy 12-30 0